

Capital Projects

Quarterly Status Report

3rd Quarter FY2019 : January 01 - March 31, 2019

Report prepared for the June 06, 2019 TA Board Meeting









SAN MATEO COUNTY TRANSPORTATION AUTHORITY QUARTERLY CAPITAL PROGRAM STATUS REPORT

TABLE OF CONTENTS

Traffic Light Report	

Level 2 Projects

Highways
00621 - U.S. 101 / Broadway Interchange Project
00622 - U.S. 101 / Willow Interchange Project
00768 - U.S. 101 / Woodside Road Interchange Project
00782 – San Pedro Creek Bridge Replacement Project9
00791 – U.S. 101 / Express Lanes Project (Previously the U.S. 101/ Managed Lanes Project) .11 $$
00793 - Route 1 Safety & Operational Improvements Project (Gray Whale Cove)
00795 - U.S. 101 / Holly Street Interchange Project
00801 – U.S. 101 / Peninsula Ave Interchange Project17
00803 – U.S. 101 / Produce Avenue Project
00805 – Highway 92 / El Camino Real Interchange Project
00822 - Route 1 Safety & Operational Improvements Project (Wavecrest Road - Poplar Street)23
100302 – U.S. 101 Managed Lanes North Project
100318 - U.S. 101 / SR 92 Interchange Area Improvements Project
100319 - U.S. 101 / SR 92 Direct Connector Project
100320 - Bayfront Expressway, Willow Road and Marsh Road Adaptive Signal Timing Project.31
100321 - Route 1/ Manor Drive Overcrossing Project
100322 – Railroad Avenue Extension Project

Level 1 Projects

Caltrain - Grade Separation & Oversight	38
00812 – Grade Separation Study - 25th Avenue Project (San Mateo)	
00813 – Grade Separation Study – Broadway Project (Burlingame)	
00814 – Grade Separation Study Report – (South Linden Avenue/Scott Street)	40
00815 – Grade Separation Study Project - Ravenswood Avenue (Menlo Park)	40
Pedestrian and Bicycle Program Project	42
Pedestrian and Bicycle Program Project Status Update	43
Definition of Terms	45
Abbreviations	46
Project Phases	47
Performance Status (Traffic Light) Criteria	

TA QUARTERLY REPORT

Level 2 Projects

	SCOPE Q2 Q3 FY19 FY19	BUDGET Q2 Q3 FY19 FY19	SCHEDULE Q2 Q3 FY19 FY19	FUNDING Page 02 03 FY19 FY19
<u>Highways</u>				2
00621 - U.S. 101 / Broadway Interchange Project Phase - Plant Establishment				3
00622 - U.S. 101 / Willow Interchange Project Phase - Construction				5
00768 - U.S. 101 / Woodside Interchange Project Phase - PS&E / ROW				6 7
00782 - San Pedro Creek Bridge Replacement Project Phase - Biological Monitoring				9
00791 - U.S. 101 Express Lanes Project (previously the U.S. 101 Managed Lanes Project) Phase - PS&E / Construction				2 11
00793 - Highway 1 Safety & Operational Improvements Project (Gray Whale Cove) Phase - Permit Engineering Evaluation Report (PEER)			B	G 1 3
00795 - U.S. 101 / Holly Street Interchange Project Phase - PS&E			RR	G 15
00801 - U.S. 101 / Peninsula Ave Interchange Project		G	RR	G 17
Phase - PA&ED				
00803 – U.S. 101 / Produce Avenue Project Phase - PA&ED				19
00805 – Highway 92 / El Camino Real Interchange Project Phase - Construction			G	G 21
00822 – Route 1 Safety & Operational Improvements Project (Wavecrest Road to Poplar Street) Phase - Final Design	G			23
100302 – U.S. 101 Managed Lanes North Project Phase - PID				25
100318 – U.S. 101 / SR 92 Interchange Area Improvements Project Phase - PID				27
100319 – U.S. 101 / SR 92 Direct Connector Project Phase - PID	ē			G G 29
100320 – Bayfront Expressway, Willow Road and Marsh Road Adaptive Signal Timing Project				6 6 31
Phase - Construction 100321 – Route 1/ Manor Drive Overcrossing Project Phase - Planning				33
Phase - Planning 100322 – Railroad Avenue Extension Project Phase - Planning		G	G	35

Level 1 Projects

Caltrain - Grade Separation & Oversight	38
00812 - Grade Separation Study - 25th Avenue Project (San Mateo) Phase - Construction	39
00813 - Grade Separation Study - Broadway Project (Burlingame) Phase - PE/ENV	39
00814 – Grade Separation Study Report – (South Linden Avenue/Scott Street) Phase - Planning	40
00815 – Grade Separation Study Project - Ravenswood Avenue (Menio Park) Phase - Planning	40
Pedestrian and Bicycle Program Project	42
Pedestrian and Bicycle Program Project Status Update	43
= Project On-Hold Image: Significant Issues 1	

<u>Level 2 Projects</u> <u>Highways</u>

000621 - U.S. 101 / BROADWAY INTERCHANGE PROJECT

TA Role: Funding Agency and design support during construction Sponsor: City of Burlingame



The project reconstructed the existing US 101/Broadway Interchange, including a new Broadway Overcrossing with a wider structure and new ramp connections to US 101 to address traffic congestion and safety concerns. TA was responsible for completing the Project Initiation Document (PID), Project Report, Environmental Documents (PÁ&ED), and Plan, Specifications and Estimate (PS&E). TA also developed the Right-of-Way Certification for the project. Caltrans is the implementation agency for the construction phase, and is responsible for utility relocation oversight. Construction phase includes right-of-way and utility relocation activities, and one-year plant establishment period for planting on City's right-of-way (R/W). Highway planting on Caltrans' right-of-way will be part of a subsequent contract following completion of the current roadway construction contract.

Project Status PID, PA&ED, and PS&E phases were completed. Interchange construction was completed in October 2017 and the one-year plant establishment period for City's planting continued through October 2018. Caltrans signed and accepted the roadway construction contract Summary: on October 28, 2018. The project is in right-of-way closeout stage and preparation for highway planting final design.

Issues:

None

Schedule:	chedule:		Original Baseline		eline (09/18)	Current Forecast		
Ŧ	Major Milestones:	Start	Finish	Start	Finish	Start	Finish	
G	PS&E	06/01/11	12/31/13	06/01/11	06/30/14	06/01/11	06/30/14	
	Construction	09/10/14	11/20/17	09/10/14	11/20/17	09/10/14	10/20/17	
	Plant Establishment (City R/W; One Year)	10/20/17	10/30/18	10/20/17	10/30/18	10/20/17	10/30/18	

Progress	(1) Continued to prepare as-built drawings.
----------	---

(2) Developed subsequent highway planting conceptual design, cost estimate and schedule with consultant. This Quarter:

(3) Conducted meeting with City of Burlingame, Caltrans and consultant to discuss conceptual design.

(4) Continued right-of-way coordination and closeout.

(5) Submitted highway planting conceptual design for Caltrans concurrance.
(6) Finalized scope and budget for subsequent highway planting final design.

Future (1) Begin subsequent highway planting final design.

Activities: (2) Execute Cooperative Agreement between TA and Caltrans and Memorandum of Understanding (MOU) between City of Burlingame and TA for highway planting phase.

(3) Present conceptual design to City of Burlingame City Council.

Issues:

Fundir

None

:		Current Contribution	Current % Contribution
	SMCTA	\$59,187,000	63%
	Others		
	Federal	\$3,613,000	4%
	State	\$24,818,000	26%
	City	\$6,120,000	7%
Total		\$93,738,000	100%

Expended	% Expended of EAC	EAC	Estimated % Contribution
\$57,053,239 96%		\$59,187,000	63%
\$3,533,569 98%		\$3,613,000	4%
\$23,987,146	\$23,987,146 97%		26%
\$6,120,000	100%	\$6,120,000	7%
\$90,693,955	97%	\$93,738,000	100%

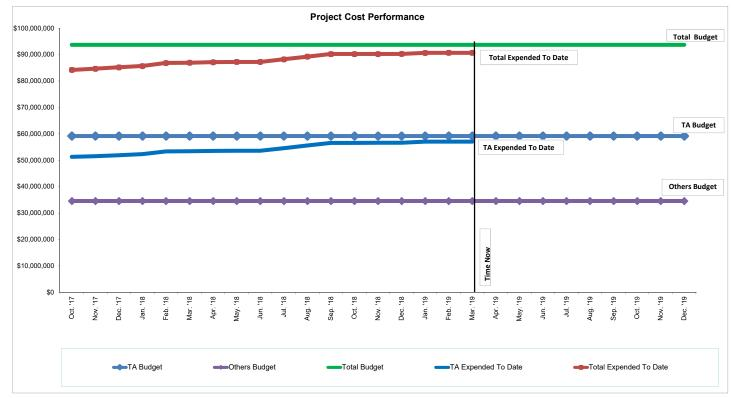
Issues:

None



Cost Analysis: Project Level	Current Approved Budget	Expended to Date	Estimate to Complete	Estimate at Completion	Variance at Completion
ТА	\$59,187,000	\$57,053,239	\$2,133,761	\$59,187,000	\$0
Others	\$34,551,000	33,640,715	\$910,285	\$34,551,000	\$0
Total Project	\$93,738,000	\$90,693,955	\$3,044,045	\$93,738,000	\$0

Note: The current budget includes the cost for subsequent highway planting work that will commence after construction completion.



* Cost inception from the beginning of current roadway construction phase.

000622 - U.S. 101 / WILLOW INTERCHANGE PROJECT

TA Role: Funding Agency **Sponsor**: City of Menlo Park

Scope:

This project will convert the existing full-cloverleaf interchange to a partial-cloverleaf interchange and replace the existing Willow Road Overcrossing with additional vehicular lanes, sidewalks on both sides, and new enhanced bikeways. The project also includes realignment and widening of on- and off-ramps, and new signals at the ramp intersections.

Project Status Summary:

TA developed the Project Study Report (PSR) in May 2005. The Environmental Document for the PA&ED phase was approved in November 2015. Caltrans completed the Plans, Specifications & Estimate (PS&E), and the project received Right-of-Way Certification. In July 2016, TA entered into a Cooperative Agreement with Caltrans and City of Menlo Park for the construction phase of the project. Project was advertised on September 26, 2016. Project bids were opened on December 16, 2016. Construction contract was awarded on February 10, 2017. Notice-to-proceed was issued on May 5, 2017. Groundbreaking ceremony was held on May 16, 2017. The project is currently in Stage 3 construction. Caltrans is performing construction administration and inspection, and has reported that the contractor has completed approximately 90% of the construction contract work, 95% of the scheduled time has been used (including time extension due to change orders) and 84% of the budget has been expended.

Issues: None

Schedule:	dule: Original Baseline		aseline	Current Ba	seline (12/17)		Current F	orecast
\wedge	Major Milestones:	Start	Finish	Start	Finish		Start	Finish
(3a)	PS&E Right of Way Construction	07/01/07 07/01/07 05/08/17	01/02/09 03/02/09 07/26/18	01/02/14 01/02/14 05/08/17	12/01/15 12/23/15 12/31/18	C	01/02/14 01/02/14 05/08/17	02/25/16 04/30/16 06/30/19
Progress This Quarter:	 Installed precas Backfilled abutn Installed overhe Continued elect Poured bridge c Poured bridge d Completed grad Installed chain I Began construct 	nent 1 and al ad signs. rical work. leck. ipproach slal ing for sidew ink fence on	outment 3. os on the wes valk on Willow retaining wall	Road and eas in the northw	est and west sides est quadrant.	s of the I	bridge.	
Future Activities:	 Shift traffic to St. Realign lanes or Perform deck gr Remove barriers Construct rubbe Construct final p Complete punch Schedule a ribbo Shift temporary Finish construct Install pedestriat 	n bridge towa inding and in s along U.S. rized hot mix aving and er list. on cutting ce traffic signal	and the center stall deck dra 101 and at rai asphalt top li osion control. remony. to permanent nt wall.	in. nps. ft.	idge sidewalk, b	arriers a	and fence.	

Issues: Early change orders, shortage of labor and materials and jobsite injuries resulted in delay in schedule. The construction is on schedule to be completed in summer 2019. Caltrans Resident Engineer and City of Menlo Park staff have been meeting with homeowners by the interchange to resolve construction issues.

Funding :		Current Contribution	Current % Contribution	Expended	% Expended of EAC	EAC	Estimated % Contribution
G	SMCTA	\$71,800,000	86%	\$54,657,334	76%	\$71,800,000	86%
	Others						
	State	\$11,552,000	14%	\$11,552,000	100%	\$11,552,000	14%
	Total	\$83,352,000	100%	\$66,209,334	79%	\$83,352,000	100%

Issues:

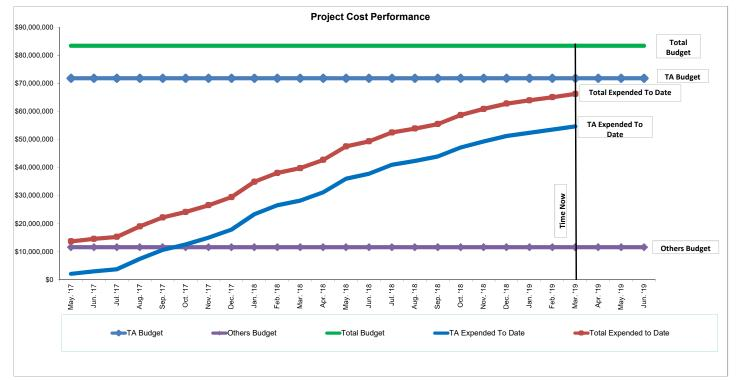
TA funding includes \$10.4 M Measure A advancement funds for construction support to be reimbursed by Caltrans once State funds become available.

Budget:

G

Current Cost Analysis: Expended to Date Estimate to Complete Estimate at Completion Variance at Completion Approved Project Level Budget \$17,142,666 \$71,800,000 \$0 TΑ \$71,800,000 \$54,657,334 \$11,552,000 \$11,552,000 \$11,552,000 \$0 Others \$0 **Total Project** \$66,209,334 \$17,142,666 \$83,352,000 \$0 \$83,352,000

Note: Budget is for PID, PA&ED, PS&E, right-of-way and construction phases.



* Cost inception from the beginning of current construction phase.

Issues: Issues associated with design discrepancies and unforeseen site conditions resulted in early changes with additional costs and time. Material and labor escalation costs resulted from project delays contribute to the additional costs. Additional costs will be covered by construction contingency funds.

000768 - U.S. 101/ WOODSIDE ROAD INTERCHANGE PROJECT

TA Role: Funding Agency

Sponsor: Redwood City (Also Implementing Agency)

Scope:

The project will improve the operation of US 101/ Woodside Road (State Route 84) Interchange by widening Woodside Road and realignment of freeway ramps. The Project will widen Woodside Road from four lanes to six lanes, reconstruct ramp connections between Woodside Road and US 101, and eliminate the existing five-legged intersection at Broadway and Woodside Road.

Project Status Summary:

Caltrans approved the Environmental Document and Final Project Report. In January 2017, the TA Board of Directors allocated additional Measure A funds to support the Plans, Specifications & Estimate (PS&E) and right-of-way support phases and the City of Redwood City has committed additional matching funds. The project is in the PS&E and right-of-way support phases. In July 2017, City increased its funding contribution to cover the increased costs associated with PS&E, right-of-way and utility verification work. TA entered into a Funding Agreement with City in August 2017 for the PS&E phase of work, and a Notice-to-proceed was issued to the design consultant. In October 2017, City entered a Cooperative Agreement with Caltrans for PS&E review and support. In February 2018, the TA Board programmed \$20,145,000 for right-of-way capital cost with allocation contingent on final right-of-way maps approved by Caltrans, cost update for rightof-way acquisitions and securing the balance of construction funds. The project is currently advancing PS&E from 65% to 95% level.

Issues:

None

edule:		Original Baseline		Current Bas	eline (3/15)	Current Forecast		
	Major Milestones:	Start	Finish	Start	Finish	Start	Finish	
	PA&ED	09/01/13	09/01/15	10/10/13	10/01/15	10/24/13	12/19/16	
	PS&E	08/01/17	05/01/20	08/01/17	05/01/20	08/01/17	05/01/20	
	Right-of-way	08/01/17	05/01/20	08/01/17	05/01/20	08/01/17	05/01/20	

Progress

(1) Continued to advance PS&E package to 95% level. This Quarter:

- (2) Continued to work on 65% structure design.
 - (3) Updated design exception fact sheet with updated accident data.
 - (4) Updated parcel summary to refresh right-of-way support scope and schedule.

(5) Continuted utility coordination and update Encroachment Policy Variance Request.

- (6) Conducted independent peer review and peer review meeting for protected intersection designs.
- (7) Prepared Peer Review Draft Report for protected intersection designs.
- (8) Submitted Foundation Reports to Caltrans.
- (9) Conducted coordination meeting with Port of Redwood City.
- (10) Began preparing for constructability review meeting.
- (11) Submitted conceptual overhead structures documents to UPRR for review.
- (12) Began coordination with California Public Utilities Commission.

Future

- (1) Continue to work on utility identification and verification.
- Activities: (2) Submit 65% structure design.
 - (3) Continue to work on utility relocation/occupation plans.
 - (4) Continue to work on geotechnical and HazMat reports.
 - (5) Continue to update Critical Path Method (CPM) schedule.
 - (6) Continue to advance PS&E package to the 95% level.

Issues: Delay on the approval of the Structure Type Selection Report affected the schedule for the development of 65% structure design. Additional work including design of sanitary sewer and water facilities, soil stabilization, right-of-way engineering and supplemental field survey could add time to the schedule delay.

Funding :		Current Contribution	Current % Contribution	Expended	% Expended of EAC	EAC	Estimated % Contribution
G	SMCTA	\$11,560,000	80%	\$7,501,524	65%	\$11,560,000	80%
	Others						
	Federal	\$0	0%	\$0	0%	\$0	0%
	State	\$0	0%	\$0	0%	\$0	0%
	City	\$2,894,000	20%	\$1,587,420	55%	\$2,894,000	20%
	Total	\$14,454,000	100%	\$9,088,945	63%	\$14,454,000	100%

Issues:

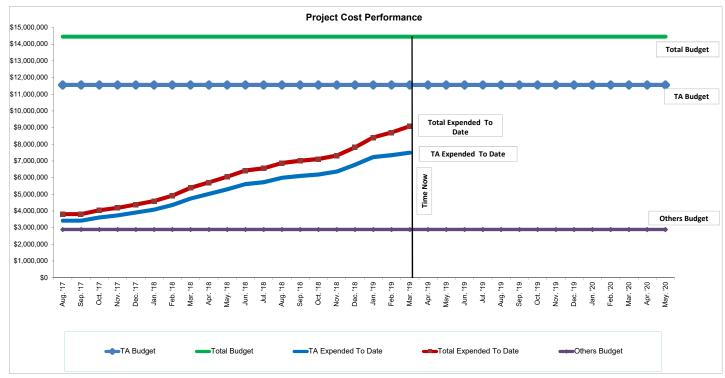
The City is working to develop a full funding plan for the construction phase of the project.

Budget:

G

Cost Analysis: Project Level	Current Approved Budget	Expended to Date	Estimate to Complete	Estimate at Completion	Variance at Completion
ТА	\$11,560,000	\$7,501,524	\$4,058,476	\$11,560,000	\$0
Others	\$2,894,000	\$1,587,420	\$1,306,580	\$2,894,000	\$0
Total Project	\$14,454,000	\$9,088,945	\$5,365,055	\$14,454,000	\$0

Note: Budget is for PA&ED, PS&E and right-of-way support phases only.



* Cost inception from the beginning of current PS&E and right-of-way phases.

Issues: Additional work including design of sanitary sewer and water facilities, soil stabilization, right-of-way engineering and supplemental field survey could result in additional cost, which will be covered by contingency funds.

000782 - SAN PEDRO CREEK BRIDGE REPLACEMENT PROJECT

TA Role: Funding Agency and technical support during construction **Sponsor**: City of Pacifica



The project replaced the existing San Pedro Creek Bridge on State Route 1 with a longer and higher structure. The project also widened San Pedro Creek bed in the vicinity of the bridge. The limits of work on State Route 1 are from 0.3 miles south of the Linda Mar Intersection to the Linda Mar Intersection in Pacifica, CA.

Project
Status
Summary:

The construction phase was administrated by Caltrans and offsite mitigation were completed in August 2016. Project is currently in Phase II biological monitoring. Environmental permits issued for the project require an additional 3-year monitoring period after the completion of plant establishment. The additional monitoring is being performed under a separate contract with Caltrans.

Issues:

None

Schedule:		Original E	Baseline	Current Ba	seline (12/17)	Current	Forecast
	Major Milestones:	Start	Finish	Start	Finish	Start	Finish
G	Plant Establishment/ Bio. Monitoring (Phase I)	10/15/15	11/30/17	10/15/15	11/30/17	10/15/15	12/31/17
	Bio. Monitoring (Phase II)	11/30/17	11/30/20	01/01/18	12/31/20	01/01/18	12/31/20

Progress	(1) Continued Phase II biological monitoring.
This Quarter:	(2) Prepared response to comments on the annual monitoring report.
	(3) Prepared and submitted annual monitoring report to Caltrans .
	(4) Performed field visit to monitor restoration plantings.

Future	(1) Continue Phase II biological	I monitoring.
--------	----------------------------------	---------------

None

None

Activities:

Issues:

Funding : Current **Current %** % Expended Estimated % EAC Expended Contribution Contribution of EAC Contribution SMCTA \$10,054,000 56% 51% \$7,712,038 95% \$8,146,866 Others Federal \$4,446,000 25% \$4,446,000 100% \$4,446,000 28% \$3,194,381 State 18% \$3,101,199 20% \$3,101,199 100% \$150,000 1% City 1% \$150,000 100% \$150,000 \$17,844,381 Total 100% \$15,409,236 97% \$15,844,065 100%

Issues:

Budget:

G

Cost Analysis: Project Level	Current Approved Budget	Expended to Date	Estimate to Complete	Estimate at Completion	Variance at Completion
ТА	\$10,054,000	\$7,712,038	\$434,828	\$8,146,866	\$1,907,134
Others	\$7,790,381	\$7,697,199	\$0	\$7,697,199	\$93,182
Total Project	\$17,844,381	\$15,409,236	\$434,828	\$15,844,065	\$2,000,316

Note: Budget for PS&E, construction, plant establishment and a 3-year biological monitoring period.



* Cost inception from the beginning of current biological monitoring phase.

000791 - U.S. 101 EXPRESS LANES PROJECT (Previously U.S. 101/ Managed Lanes Project)

TA Role: Funding Agency / Co-Implementer / Co-Sponsor Sponsors: C/CAG and TA



This project will provide Express Lanes in both northbound and southbound directions of US 101 from the proposed Express Lanes in Santa Clara County to I-380 in San Mateo County.

The PSR-PDS was approved on May 4, 2015, and a Supplemental PSR-PDS was approved on June 3, 2016. The project charter was finalized in August 2016. In February 2017, the project began a series of meetings to inform the City's staff (located in the vicinity of the Project limits) about the project and potential benefits and impacts. The preparation of Draft Environmental Document (DED) and Draft Project Report were completed. The DED was released for public circulation and comment on November 21, 2017. The comment period was closed on January 19, 2018. In February 2018, TA Board programmed and allocated \$22,000,000 for PS&E, right-of-way and construction. Allocation for construction conditioned on completion of PS&E and right-of-way. Based on comments received on the DED, it was determined that modifications of some sections of the DED is necessary. To provide ample opportunity for public input, a 30-day partial recirculation was established. The partial recirculation of the PA&ED phase was completed in October 2018. The design for the southern segment, which involves the conversion of the existing high-occupancy vehicle (HOV) lanes between Santa Clara County line and Whipple Ave, was completed in March 2019 while the design phase for the northern segment north of Whipple Ave Interchange continues. Construction of the southern segment began in March 2019.

Issues:

None

Schedule:		Original	Baseline	Current Ba	seline (3/19)	Current	Forecast	
	Major Milestones:	Start	Finish	Start	Finish	Start	Finish	
G	PS&E	05/01/18	05/31/19	05/01/18	12/31/19	05/01/18	12/31/19	
	Construction	03/01/19	11/30/21	03/01/19	11/30/21	03/01/19	11/30/21	
	(1) Addressed comn	nents and sub	mitted 65% PS&F	for the northern s	eament			
rogress	(2) Conducted const					is and Kiewit for	the northern s	egment.
This Quarter:	(3) Bogon 65% estin							0
nis Quarter.	(4) TA and C/CAG E				ship of the toll fa	cilities and cont	ract with the Ba	ay Area Infrasture Fina
	Authority (BAIFA) to							
	(5) Conducted on-go				teo.			
	(6) Addressed comn			ithern segment.				
	(7) Began constructi							
	(8) Submitted draft a					outhern segmer	nt to Caltrans.	
	(9) Began constructi	ion coordinatio	n with U.S. 101/W	Illow Interchange	Project.			
- uture					- 4			
	(1) Address Caltrans			0	nt.			
Activities:	(2) Advance design							
	(3) Continue coordir				Sustam Managar			
	(4) Execute agreem							
	(5) Begin construction	un coordinatio	1 WIULU.S. 101/ H	ony Sueet Interch	ange Project.			

(6) TA and C/CAG Boards to form a Joint Powers Authority (JPA) to exercise the shared rights and responsibilities as joint owners of the project.

Issues: The project was broken down into northern and southern segments. The design phase for the southern segment was completed. The project was rebaselined to reflect the schedule for both segments.

nding :		Current Contribution	Current % Contribution	Expended	% Expended of EAC	EAC	Estimated % Contribution
G	SMCTA	\$32,500,000	27%	\$24,295,768	75%	\$32,500,000	27%
	Others						
	Federal	\$9,500,000	8%	\$9,500,776	100%	\$9,500,000	8%
	State	\$74,810,000		\$0	0%	\$74,810,000	62%
	Private*	\$3,000,000	3%	\$3,000,000	100%	\$3,000,000	3%
	Total	\$119,810,000	38%	\$36,796,544	31%	\$119,810,000	100%

* \$3M from SAMCEDA Funding Agreement.

Issues:

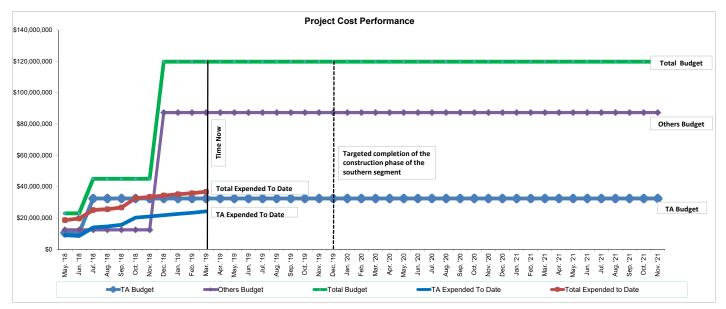
F

An additional \$9.5M of federal funds were added to the project budget in October 2017 for preliminary engineering work. \$22M of Measure A funds were included in the table above for PS&E, right-of-way and construction for southern segment. \$74.81M of \$220M of Senate Bill 1 (SB 1) funding was allocated by CTC and was added in the funding table.

Budget:

Cost Analysis: Project Level	Current Approved Budget	Expended to Date	Estimate to Complete	Estimate at Completion	Variance at Completion	
ТА	\$32,500,000	\$24,295,768	\$8,204,232	\$32,500,000	\$0	
Others	\$87,310,000	\$12,500,776	\$74,809,224	\$87,310,000	\$0	
Total Project	\$119,810,000	\$36,796,544	\$83,013,456	\$119,810,000	\$0	

Note: Budget is for PID, PA&ED, PS&E and right-of-way and construction phases.



* Cost inception from the beginning of current design phase.

Issues: An additional \$9.5 M of federal funds were added to the project budget in October 2017 for preliminary engineering work. An additional of \$22 M of Measure A funds were added to the project budget in July 2018. \$74.81M of Senate Bill 1 (SB 1) funding was added to the project budget in December 2018.

000793 - HIGHWAY 1 SAFETY & OPERATIONAL PROJECT (GRAY WHALE COVE)

TA Role: Implementing and Funding Agency Sponsor: County of San Mateo

Scope:

Safety and mobility improvement to relieve traffic congestion, improve throughput, and enhance safety for motorists, bicyclists and pedestrians along a 7-mile stretch of Highway 1 from Gray Whale Cove to Miramar. Scope of project includes Preliminary Planning Study (PPS), Permit Engineering Evaluation Report (PEER) and Encroachment Permit phases.

Project Status Summary:

G

The Final PPS was issued on August 31, 2015. Improvements were grouped into five general locations with two or three alternatives evaluated for each location. Four public outreach meetings were held on the coast. Project delivery recommendations are included in the final PPS report. The project stakeholders are in favor of the Gray Whale Cove improvement location. In November 2016, the Gray Whale Cove improvement alternative was selected to move forward as a standalone project under the Caltrans PEER process. The PEER will serve as the Project Initiation Document (PID) and Project Approval document to enter the Caltrans Encroachment Permit process. In September 2017, TA and the County of San Mateo entered a Memorandum of Understanding to begin work associated with the PEER phase and Notice-to-proceed was issued to design consultant on September 27, 2017. Project is in final design.

Issues:

Progress

None

Schedule:		Original Baseline		Current Bas	seline (01/19)	Current Forecast		
\wedge	Major Milestones:	Start	Finish	Start	Finish	Start	Finish	
Y	PPS PEER	03/03/14 09/27/17	06/30/15 09/30/18	03/03/14 09/27/17	12/31/15 04/30/19	03/03/14 09/27/17	08/31/15 08/30/19	

(2) Continued to finalize remaining Environmental Memos and documents. This Quarter: (3) Conducted an independent check of the 100% PS&E package. (4) Finalized and submitted 100% PS&E package to Caltrans for review. (5) Reviewed and addressed Caltrans comment on 100% PS&E package. (6) Obtained approval on Visual Impact Analysis Memo.

(7) Conducted informal consultantion with U.S. Fish and Wildlife Service (USFWS) and addressed their comments.

(8) Continued to assist Caltrans to prepare documentation for Coastal Development Permit.

(1) Continued to work with Caltrans for Design Standard Decision Document approval.

(9) Continued work to fulfill NEPA requirements.

(10) Submitted revised Section 4(f) and the Air and Noise Memo.

(11) Obtained Caltrans approval on the Air Quality Documentation.

Future (1) Advance the PS&E package from 100% level to final design level. Activities:

- (2) Finalize remaining Environmental Memos and documents.
- (3) Obtain Design Standard Decision Document approval from Caltrans.
- (4) Obtain Coastal Development Permit.
- (5) Conduct formal consultation with U.S. Fish and Wildlife Service.

County of San Mateo is pursuing federal funding, which requires the preparation of NEPA document. USFWS requested a full formal Issues: consultation which added 4 months to the project schedule. The PEER schedule is extended to the end of August.



	Current Contribution	Current % Contribution
SMCTA	\$1,500,000	100%
Others		
Federal	\$0	0%
State	\$0	0%
City	\$0	0%
Total	\$1,500,000	100%

Expended	% Expended of EAC
\$719,340	48%
\$0	0%
\$0	0%
\$0	0%
\$719,340	48%

EAC	Estimated % Contribution
\$1,500,000	100%
\$0	0%
\$0	0%
\$0	0%
\$1,500,000	100%

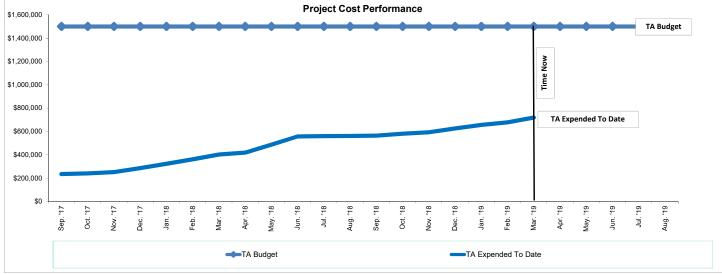
Issues:

None



Cost Analysis: Project Level	Current Approved Budget	Expended to Date	Estimate to Complete	Estimate at Completion	Variance at Completion
ТА	\$1,500,000	\$719,340	\$780,660	\$1,500,000	\$0
Others	\$0	\$0	\$0	\$0	\$0
Total Project	\$1,500,000	\$719,340	\$780,660	\$1,500,000	\$0

Note: Budget is for PPS, PEER and construction phases. Any cost saving from PEER phase will be made available for subsequent construction phase.



* Cost inception from the beginning of current PEER phase.

None

Issues:

000795 - U.S. 101/ HOLLY STREET INTERCHANGE PROJECT

TA Role: Funding Agency

Sponsor: San Carlos (Also Implementing Agency)

Scope:	This project will convert the existing interchange to a partial cloverleaf interchange, realign on- and off-ramps, add signalized intersections, and add new and widened sidewalks with the addition of bike lanes.						
Project Status Summary:	The environmental document was certified by Caltrans on June 19, 2015. Final Project Report for the interchange was approved by Caltrans on September 25, 2015. PS&E phase of work was commenced in July 2015. The 65% design was submitted to Caltrans in November 2015. The interchange project was combined with the pedestrian overcrossing project, for which a Supplemental Project Report and Environmental Certification Revalidation are required and were approved in March 2018. 100% PS&E package was approved by Caltrans in June 2018. The City of San Carlos plans to combine the interchange project with the pedestrian overcrossing as a single construction project. The project is in preparation for advertisement.						
Issues:	None						
Schedule:		Original Baseline	Current Baseline (03/15)	Current	Forecast		
	Major Milestones:	Start Finish	Start Finish	Start	Finish		
R	PA&ED PS&E Right-of-way	05/01/13 12/31/14 07/30/15 10/30/16 07/30/15 12/30/16	05/01/13 05/22/15 07/30/15 12/30/16 07/30/15 12/30/16	05/01/13 07/30/15 07/30/15	6/19/2015* 9/30/2018* 9/30/2018*		
Progress This Quarter:	 (1) Continued to finalize bid package and prepare to advertise project. (2) Secured Caltrans Encroachment and Regulatory Permits for construction. (3) Continued to finalize Funding Agreement. (4) Addressed constructability comments. (5) Began addressing Caltrans comments on traffic handling. 						
Future Activities:	 (1) Finalize bid package and advertise project. (2) Execute Funding Agreement. (3) Begin construction coordination with U.S. 101 Express Lanes Project. 						
Issues:	*Delay in obtaining permits affected the project schedule. Schedule will be updated once City of San Carlos completes analysing schedule impacts.						

Funding :			Current Contribution	Current % Contribution	Expended	% Expended of EAC	EAC	Estimated % Contribution
	SMCTA		\$3,000,000	80%	\$2,855,583	95%	\$3,000,000	80%
G	Others							
		Federal		0%		0%		0%
		State		0%		0%		0%
		City	\$763,063	20%	\$710,117	93%	\$763,063	20%
	Total		\$3,763,063	100%	\$3,565,700	95%	\$3,763,063	100%

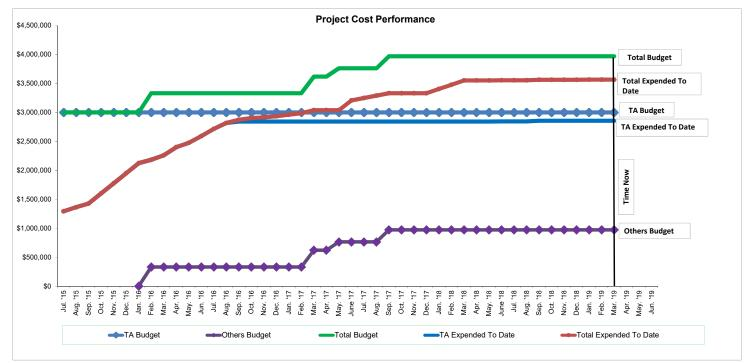
Issues:

The current funding table does not include funding for construction phase. A total of \$14.59 M of Measure A funds were allocated for construction and right-of-way phases which included \$10.72 M funding allocation through the 2015 Highway Call-For-Project, and \$3.87 M allocation through a special circumstance request by the City of San Carlos. Allocation of Measure A funds for construction was conditioned upon the completion of design. City of San Carlos also committed \$4.53 M of matching funds for construction, construction support and rightof-way. Measure A funds will not contribute to the decorative lighting components of the project.

Budget: C

Cost Analysis: Project Level	Current Approved Budget	Expended to Date	Estimate to Complete	Estimate at Completion	Variance at Completion
ТА	\$3,000,000	\$2,855,583	\$144,417	\$3,000,000	\$0
Others	\$763,063	\$710,117	\$52,946	\$763,063	\$0
Total Project	\$3,763,063	\$3,565,700	\$197,363	\$3,763,063	\$0

Note: Budget is for PA&ED and PS&E phases only. Budget does not include the \$100,000 fund provided by TA's Pedestrian and Bicycle Program for the Pedestrian Overcrossing Study.



^{*} Cost inception from the beginning of current phase.

Issues:

In September 2017, City allocated additional \$208,233 to cover the increased costs and scope associated with utility relocation, retaining wall design, and decorative arches and lighting features. In December 2017, TA Board allocated an additional \$3.87 M for the construction phase, which includes \$2.38 M of additional construction funds and \$1.49 M of supplemental contingency funds.

000801 - U.S. 101/ PENINSULA AVE INTERCHANGE PROJECT

TA Role: Implementing Agency and Funding Agency **Sponsor:** City of San Mateo

Scope:	The project will modify the existing US 101/Peninsula Avenue interchange to relieve traffic congestion and improve safety. The current project scope includes Project Initiation Document (PID), and Project Approval and Environmental Document (PA&ED) phases.						
Project Status Summary:	The Project Study Report - Project Development Support (PSR-PDS) for the PID phase was completed. The PA&ED phase commenced on June 1, 2016. The kick-off meeting was held on June 20, 2016. TA entered a Cooperative Agreement with Caltrans in January 2017 for Caltrans to perform Independent Quality Assurance and review and approval of environmental documents. The project is currently in scoping for traffic study. Other environmental and technical studies are currently on hold until traffic scoping is complete.						
Issues:	Delay in issuing baseline schedule due to additional public meetings requested by the City of Burlingame to address potential traffic impact on City's streets.						
Schedule:	Original Baseline Current Baseline (8/16) Current Forecast						
	Major Milestones: Start Finish Start Finish Start Finish						
R	PSR-PDS 02/18/14 06/30/15 02/18/14 06/30/15 02/18/14 05/22/15						
(3a)	PA&ED 06/01/16 TBD* 06/01/16 TBD* 06/01/16 TBD*						
	Baseline schedule for PA&ED will be developed after traffic scoping is finalized. Traffic scoping is anticipated to complete in Spring 2019.						
Progress This Quarter:	 Obtained Caltrans approval on the traffic memo in January 2019. Continued to refine on traffic forecast model. Continued to coordindate with City of Burlingame on information needed to be incoprated in the travel demand model. Conducted traffic scoping and coordination meetings with project stakeholders. Began preliminary 2045 Traffic Operational Analysis. 						
Future Activities:	 (1) Set baseline schedule when traffic scope is determined. (2) Conduct draft 2045 Build Traffic Operation Analysis Report review meeting. (3) Continue coordination with City of Burlingame. 						

Issues: Additional traffic studies and enhanced public outreach could potentially impact the project schedule.

Funding :		Current Contribution	Current % Contribution	Expended	% Expended of EAC	EAC	Estimated % Contribution
G	SMCTA	\$3,500,000	100%	\$1,592,170	45%	\$3,500,000	100%
	Others						
	Federal	\$0	0%	\$0	0%	\$0	0%
	State	\$0	0%	\$0	0%	\$0	0%
	City	\$0	0%	\$0	0%	\$0	0%
	Total	\$3,500,000	100%	\$1,592,170	45%	\$3,500,000	<mark>100%</mark>

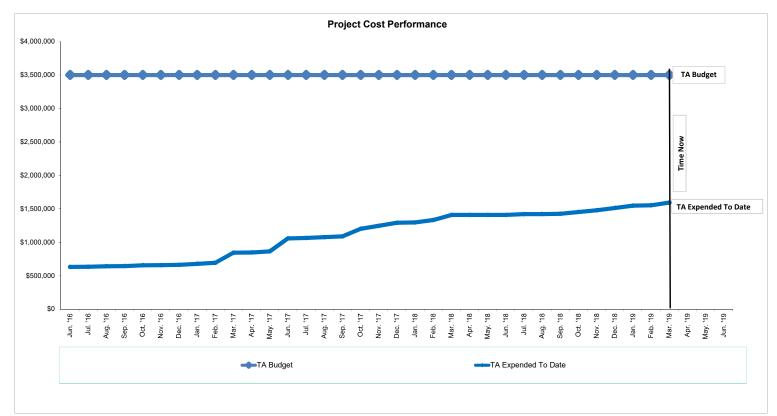
Issues:

None

Budget:	
G	

Cost Analysis: Project Level	Current Approved Budget	Expended to Date	Estimate to Complete	Estimate at Completion	Variance at Completion
ТА	\$3,500,000	\$1,592,170	\$1,907,830	\$3,500,000	\$0
Others	\$0	\$0	\$0	\$0	\$0
Total Project	\$3,500,000	\$1,592,170	\$1,907,830	\$3,500,000	\$0

Note: Budget is for PID and PA&ED phases.



* Cost inception from the beginning of current PA&ED phase.

Issues: Cost associated with additional traffic studies and enhanced public outreach will require additional funding to complete the environmental phase of the project.

000803 - U.S. 101 / PRODUCE AVENUE PROJECT

TA Role: Funding Agency

Scope:

Progress

This Quarter:

Sponsor: City of South San Francisco (Also Implementing Agency)

Project scope is to study alternatives for a new interchange and street that connect from Utah Street on the east side of US 101 to San Mateo Avenue on the west side of US 101. The project will study alternatives to enhance safety, improve traffic operations, provide a new local east-west connection across US 101, and improve bicycle and pedestrian facilities. Project The Project Study Report - Project Development Support (PSR-PDS) documents were approved by Caltrans in August 2015 . The City Status of South San Francisco selected a consultant team to proceed with the environmental studies (PA&ED phase) and issued a Notice-toproceed in September 2017. Project is currently in preparation of engineering technical studies for PA&ED phase. Summary: Issues: None **O** - I- - -I- -I - -<u>...</u> ... ~ . -... ~ . -.

(2) Continued to update design alternatives and develop a new alternative (Alternative 6) to minimize right-of-way impacts.

Schedule:		Original B	aseline	Current Ba	seline (9/17)	Current	Forecast	
	Major Milestones:	Start	Finish	Start	Finish	Start	Finish]
G	PSR-PDS	04/01/14	11/01/14	07/01/14	07/01/15	07/31/14	10/30/15	
	PA&ED	05/15/17	09/15/19	05/15/17	12/31/19	09/22/17	12/31/19	

	 (4) Continued to develop the Alternative Analysis Matrix. (5) Discussed with Caltrans regarding the project future forecast challenges. (6) Continued working on the Cultural/Biology/Community Impact Studies. (7) Continued working on the future forecast data for Design Year 2045.
Future Activities:	 (1) Continue Environmental Studies. (2) Continue Traffic Studies. (3) Finalize and resubmit the Alternatives Analysis Matrix to Caltrans. (4) Complete and submit Purpose and Need Statement to Caltrans.
_	

(1) Refined Purpose & Need Statement per Caltrans comments.

(4) Continued to develop the Alternative Analysis Matrix.

(3) Presented alternatives to City of South San Francisco City Council.

The City of South San Francisco staff has been working with the consultant to develop a new alternative to minimize right-of-way impacts. Issues: The new alternative was presented to City Manager on 02/05/19 and 03/05/19 and City Council members on 03/20/19.

Funding :		Current Contribution	Current % Contribution	Expended	% Expended of EAC	EAC	Estimated % Contribution
G	SMCTA	\$3,550,000	92%	\$1,490,633	42%	\$3,550,000	92%
	Others						
	Federal		0%		0%		0%
	State		0%		0%		0%
	City	\$300,000	8%	\$66,222	22%	\$300,000	8%
	Total	\$3,850,000	100%	\$1,556,856	40%	\$3,850,000	100%

Issues:

None

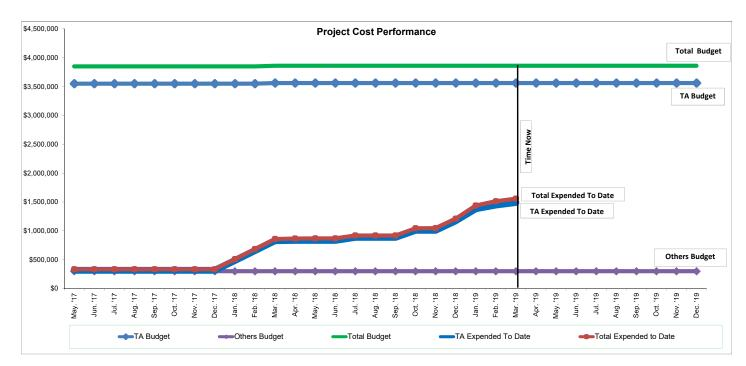
Budget:

G

TA QUARTERLY STATUS REPORT

Cost Analysis: Project Level	Current Approved Budget	Expended to Date	Estimate to Complete	Estimate at Completion	Variance at Completion
ТА	\$3,550,000	\$1,490,633	\$2,059,367	\$3,550,000	\$0
Others	\$300,000	\$66,222	\$233,778	\$300,000	\$0
Total Project	\$3,850,000	\$1,556,856	\$2,293,144	\$3,850,000	\$0

Note: Budget is for PSR-PDS and PA&ED phases.



* Cost inception from the beginning of current PA&ED phase.

Issues:

None

000805 - HIGHWAY 92 / SR 82 (EL CAMINO REAL) INTERCHANGE PROJECT

TA Role: Funding Agency

Sponsor: City of San Mateo

This project converted the existing interchange to a partial cloverleaf interchange, realigned and wideedn on-ramp and off-ramp, and added signalized intersections at ramp termini. The project also included widening sidewalks and added bike lanes on State Route 82.

Project Status Summary:

Scope:

G

Caltrans completed the 100% PS&E. Caltrans HQ approved the package for Ready-To-List. Right-of-Way Certification was received on May 9, 2016. On June 28, 2016, TA entered into a Cooperative Agreement with Caltrans and City of San Mateo for Construction phase of the project. Bids opened on December 6, 2016. Construction contract was awarded in January 2017. Notice-to-Proceed was issued on April 17, 2017 and the project kick-off meeting was held on April 24, 2017. Caltrans accepted the construction contract work on August 2, 2018. The project is in scoping for subsequent highway planting.

Issues: None

Schedule:		Original E	Baseline	Current Ba	seline (09/18)	Current I	Forecast
	Major Milestones:	Start	Finish	Start	Finish	Start	Finish
G	PS&E	07/01/14	07/01/15	07/01/14	01/30/16	07/01/14	05/16/16
	Construction	04/17/17	12/05/17	04/17/17	08/31/18	04/17/17	08/31/18

Progress This Quarter:

(1) Continued to prepare project closeout.
 (2) Continued scoping for subsequent highway planting contract.

Future Activities:

(1) Complete project closeout.

(2) Develop scope, budget and schedule for subsequent highway planting contract.

(3) Issue Request-for-proposal for selection of a consultant team to perform highway planting design.

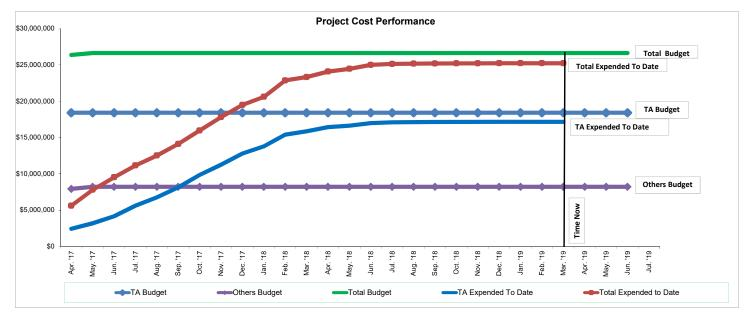
Issues:

None

ding :		Current Contribution	Current % Contribution	Expended	% Expended of EAC	EAC	Estimated % Contribution
	SMCTA	\$18,400,000	69%	\$17,162,220	93%	\$18,400,000	69%
	Others						
	Federal	\$1,980,000	7%	\$1,980,000	100%	\$1,980,000	7%
	State	\$5,050,000	19%	\$4,899,198	97%	\$5,050,000	19%
	City	\$1,181,535	4%	\$1,186,901	100%	\$1,181,535	4%
	Total	\$26,611,535	100%	\$25,228,319	95%	\$26,611,535	<mark>100%</mark>

Budget:						
G	Cost Analysis: Project Level	Current Approved Budget	Expended to Date	Estimate to Complete	Estimate at Completion	Variance at Completion
	ТА	\$18,400,000	\$17,162,220	\$1,237,780	\$18,400,000	\$0
	Others	\$8,211,535	\$8,066,100	\$145,435	\$8,211,535	\$0
	Total Project	\$26,611,535	\$25,228,319	\$1,383,216	\$26,611,535	\$0

Note: Budget is for PA&ED, PS&E, right-of-way and construction phases.



* Cost inception from the beginning of current phase.

000822 - ROUTE 1 SAFETY AND OPERATIONAL IMPROVEMENTS PROJECT WAVECREST ROAD TO POPLAR STREET

TA Role: Funding Agency

Sponsor: City of Half Moon Bay

None



This project will provide safety enhancement and operational improvements on State Route (SR) 1 from Wavecrest Road to Poplar Street. The project will extend the two southbound traveled lanes to the intersection of SR 1 and Wavecrest Road and lengthen the existing southbound left-turn lane at Main Street. The project will also signalize the intersection and Main Street and Higgins Canyon Road and modify the median islands. In addition, the project will provide a multi-use path along Higgins Canyon Road.

ProjectCaltrans approved the Permit Engineering Evaluation Report (PEER) in December 2017 and environmental clearance has beenStatussecured for the project that satisfied the conditions of the allocation of Measure A for design phase. The project is in preparation ofSummary:necessary agreements to begin construction phase.

lssues:

Schedule:		Original	Baseline	Current Bas	seline (12/18)	Current	Forecast
	Major Milestones:	Start	Finish	Start	Finish	Start	Finish
G	Preliminary Design	03/01/18	12/31/18	03/01/18	12/31/18	03/01/18	12/31/18
	Final Design	01/01/19	03/31/19	01/01/19	03/31/19	01/01/19	03/31/19
his Quarter:	 (1) Submitted 100% F (2) Submitted Encroa (3) Prepared draft fun 	chment Peri	nit package to	Caltrans.			

Future	(1) Obtain Caltrans approval on 100% PS&E and Encroachment Permit.
Activities:	(2) Obtain TA Board approval for construction fund allocation.
	(3) Begin project closeout.
	(4) Finalize and execute Funding Agreement for construction phase once project receives design approval from Caltrans.

Issues: None

Funding :			Current Contribution	Current % Contribution
G	SMCTA		\$300,000	100%
	Others			
		Federal	\$0	0%
		State	\$0	0%
		City	\$0	0%
	Total		\$300,000	100%

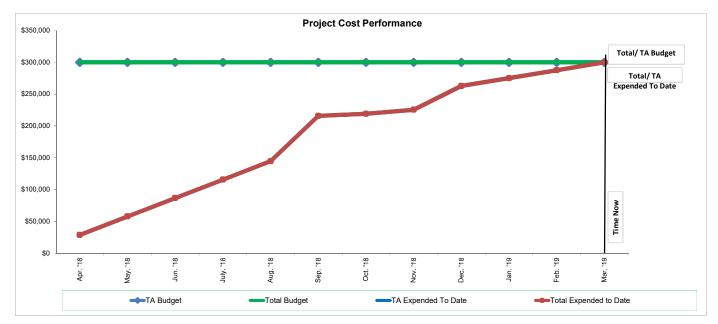
Expended	% Expended of EAC
\$300,000	100%
\$0	0%
\$0	0%
\$0	0%
\$300,000	100%

	Estimated %
EAC	Contribution
\$300,000	100%
\$0	0%
\$0	0%
\$0	0%
\$300,000	100%

Budget:

Cost Analysis: Project Level	Current Approved Budget	Expended to Date	Estimate to Complete	Estimate at Completion	Variance at Completion
ТА	\$300,000	\$300,000	\$0	\$300,000	\$0
Others	\$0	\$0	\$0	\$0	\$0
Total Project	\$300,000	\$300,000	\$0	\$300,000	\$0

Note: Budget is for design phase only.



Issues: The TA has programmed \$3.2 M of Measure A Funds for the construction phase with allocation conditioned on securing final design approval and all required permits.

100302 - U.S. 101 Managed Lanes North Project

TA Role: Funding Agency/ Co-Sponsor

Sponsor: C/CAG and TA (In Coordination With SFCTA)

Scope: This project will provide Managed Lanes on US 101 and I 280 from the terminus of US 101 Managed Lanes project in San Mateo County near the I-380 interchange into downtown San Francisco at the terminus of I 280 at 5th Street/ King Street. This project will complete managed lanes gap along US 101 in San Mateo County. The Project Initiation Document (PID) will refine the alternatives for managed lanes based on inputs from the C San Francisco Freeway Corridor Management Study Phase 2 in San Francisco County. Project In October 2015, TA Board programmed and allocated \$8,000,000 for the environmental phase of the US 101 Auxiliary Lanes Project. Based on Status the environemental studies conducted and growing traffic congestion, it was determined that there is a need to consider the extension of Managed Lanes north of I-380, which was not included in the scope of the approved PID for the Auxiliary Lanes Project. In Janauary 2018, TA Board Summary: reallocated \$1,000,000 previously-allocated for the environmental phase of the US 101 Auxiliary Lanes Project (Oyster Point to San Francisco County Line) to this PID scope of work. TA is committed to fund up to \$750,000 or 50% of the costs associated with the PID phase. A Notice-toproceed was issued for PID scope of work in March 2018. Project is currently in preparation of collecting data and refining alternatives. Issues: None Schedule: **Original Baseline** Current Baseline (09/18) **Current Forecast** Major Milestones: Start Finish Start Finish Start Finish G PID (PSR-PDS) 08/01/18 08/31/19 08/01/18 08/31/19 08/01/18 08/31/19 Progress (1) Conducted comment resolution workshop. This Quarter: (2) Addressed comments on Draft PSR-PDS. (3) Submitted Final Draft PSR-PDS to Caltrans on 03/25/19. (4) Conducted risk assessment workshop. (5) Conducted focus meeting on non-standard design features and traffic accident data, analysis and forecasting methodology. (6) Began scoping for Project Approval and Environmental Document (PA&ED) phase. (7) Coordinated with San Francisco County Transportation Authority to add early traffic studies into the consultant contract. The early traffic studies will focus on collecting updated data in advance of the environment study (PA&ED) phase. Future (1) Perform joint data collection. Activities: (2) Address comments on Final Draft PSR-PDS. (3) Submit Final PSR-PDS. (4) Obtain approval and signatures on Final PSR-PDS. (5) Obtain concurrence on traffic analysis methodology. (6) Submit encroachment permit package. Issues: The project team determined that performing early traffic studies will optimize the PA/ED schedule and the stakeholders collectively agreed to extend the term of the consultant work to Sept 2019. The project schedule will be updated once the early traffic studies begin.

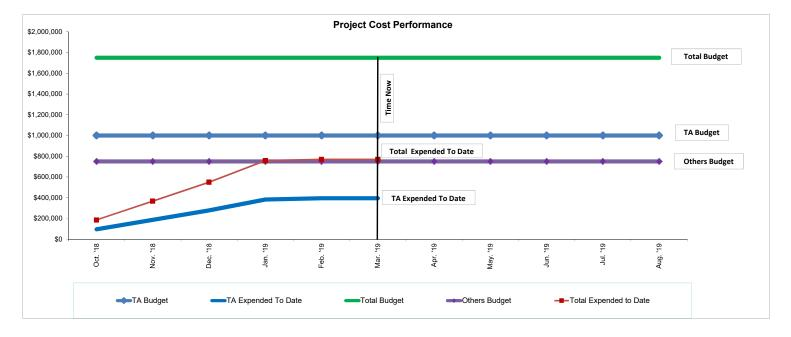
Funding :	_		Current Contribution	Current % Contribution	Expended	% Expended of EAC	EAC	Estimated % Contribution
G	SMCTA		\$1,000,000	57%	\$395,213	40%	\$1,000,000	57%
	Others							
		Federal	\$0	0%	\$0	0%	\$0	0%
		State	\$0	0%	\$0	0%	\$0	0%
		SFCTA & CMA	\$750,000	43%	\$374,993	50%	\$750,000	43%
	Total		\$1,750,000	100%	\$770,206	44%	\$1,750,000	100%

Issues:

В	udget:
ſ	G

Cost Analysis: Project Level	Current Approved Budget	Expended to Date	Estimate to Complete	Estimate at Completion	Variance at Completion
ТА	\$1,000,000	\$395,213	\$604,787	\$1,000,000	\$0
Others	\$750,000	\$374,993	\$375,007	\$750,000	\$0
Total Project	\$1,750,000	\$770,206	\$979,794	\$1,750,000	\$0

Note: Budget is for PID phase only.



Issues:

None

100318 - U.S. 101 / SR 92 INTERCHANGE AREA IMPROVEMENTS PROJECT

TA Role: Implementing and Funding Agency Sponsor: City of Foster City, City of San Mateo

Scope: The project will identify the short-term improvements to improve traffic safety and increase mobility at the vicinity of the US 101/ SR 92 interchange. The improvements include constructing an additional lane to westbound SR 92 to southbound US 101 connector ramp, modifying lane merge from US 101 connector ramps to eastbound SR 92, modifying southbound US 101 Fashion Island Boulevard exit G ramp, and modifying the widening of US 101 Hillsdale Boulevard exit ramp. Project The project is currently in development of alternative analysis and technical studies for Project Study Report - Project Development Status Support (PSR-PDS). Approval of a PSR-PDS will serve as a Project Initiation Document (PID) to advance the project to environmental Summary: study phase. Issues: None Schedule: **Original Baseline** Current Baseline (12/01) **Current Forecast** Major Milestones: Start Finish Start Finish Start Finish PID 06/01/18 06/30/19 10/01/18 11/01/19 10/01/18 11/01/19 Progress (1) Conducted Caltrans kick-off meeting, Purpose and Need meeting, and Geometrics focus meeting This Quarter: (2) Continued to refine Purpose and Need Statement. (3) Completed data collection. (4) Began to develop Project Description (5) Began to develop geometric layout and alternatives. (6) Began to develop engineering analyses. (7) Began to develop Risk Register. (8) Submitted Design Standard Risk Assessment Matrix for Caltrans to review. Future (1) Address Caltrans comments and refine Design Standard Risk Assessment Matrix. Activities: (2) Finalize and submit Draft PSR-PDS to Caltrans and project stakeholders. (3) Address Caltrans comments on Draft PSR-PDS.

Issues: The City of San Mateo requested that the TA review the proposed Hillsdale off-ramp geometric design against the Hillsdale pedestrian overcrossing location.

Funding :		Current Contribution	Current % Contribution	Exp	ended	% Expended of EAC
	SMCTA	\$630,000	90%	\$1	24,799	20%
	Others					
	Federal	\$0	0%		\$0	0%
	State	\$0	0%		\$0	0%
	Cities	\$70,000	10%		\$7,759	11%
	Total	\$700,000	100%	\$1	32,558	31%

EAC	Estimated % Contribution
\$630,000	90%
\$0	0%
\$0	0%
\$70,000	10%
\$700,000	100%

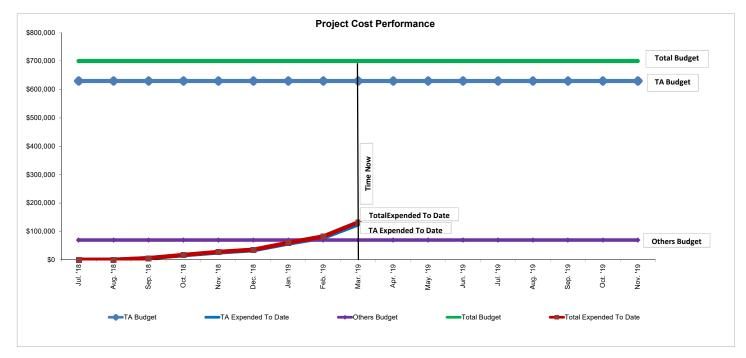
Issues:

Budget:

GZ

Cost Analysis: Project Level	Current Approved Budget	Expended to Date	Estimate to Complete	Estimate at Completion	Variance at Completion
TA	\$630,000	\$124,799	\$505,201	\$630,000	\$0
Others	\$70,000	\$7,759	\$62,241	\$70,000	\$0
Total Project	\$700,000	\$132,558	\$567,442	\$700,000	\$0

Note: Budget is for PID phase only.



Issues: None

28

100319 - U.S. 101 / SR 92 DIRECT CONNECTOR PROJECT

TA Role: Implementing and Funding Agency **Sponsor**: City of Foster City, City of San Mateo

Scope: The project will identify the long-term improvements to address traffic congestion and increase mobility at the US 101/ SR 92 interchange. Project will study a high-occupancy vehicle (HOV) direct connectors from westbound SR 92 to northbound and southbound US 101, a branch connector from the existing southbound US 101 to eastbound SR 92 connector, and widening of eastbound SR 92 Bridge over Seal Slough. C Project The project is currently in development of alternative analysis and technical studies for Project Study Report - Project Development Support Status (PSR-PDS). Approval of a PSR-PDS will serve as a Project Initiation Document (PID) to advance the project to environmental study phase. Summary: Issues: None Schedule: Current Baseline (09/18) **Original Baseline Current Forecast** Major Milestones: Start Finish Start Finish Finish Start G PID 06/01/18 06/30/19 10/01/18 12/31/19 10/01/18 12/31/19 Progress (1) Conducted Caltrans kick-off meeting, and Purpose and Need meeting This Quarter: (2) Continued to refine Purpose and Need Statement. (3) Completed data collection. (4) Began to develop Project Description (5) Began to develop geometric layout and alternatives. (6) Began to develop engineering analyses. Future (1) Conduct Geometrics Focus meeting. Activities: (2) Refine Purpose and Need Statement. (3) Develop Design Standard Risk Assessment Matrix. (4) Develop Risk Register. Issues: None

Funding :			Current Contribution	Current % Contribution
G	SMCTA		\$2,207,000	99%
	Others			
		Federal	\$0	0%
		State	\$0	0%
		Cities	\$23,000	1%
	Total		\$2,230,000	100%

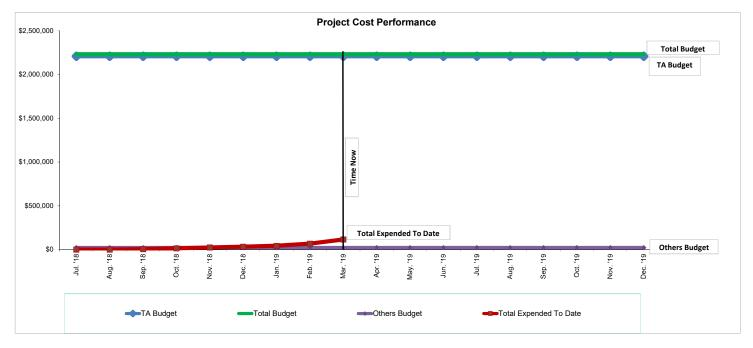
Expended	% Expended of EAC
\$115,140	5%
\$0	0%
\$0	0%
\$748	3%
\$115,888	5%

EAC	Estimated % Contribution
\$2,207,000	99%
\$0	0%
\$0	0%
\$23,000	1%
\$2,230,000	100%

В	ud	get:
ſ		

Cost Analysis: Project Level	Current Approved Budget	Expended to Date	Estimate to Complete	Estimate at Completion	Variance at Completion
ТА	\$2,207,000	\$115,140	\$2,091,860	\$2,207,000	\$0
Others	\$23,000	\$748	\$22,252	\$23,000	\$0
Total Project	\$2,230,000	\$115,888	\$2,114,112	\$2,230,000	\$0

Note: Budget is for PID phase only.



100320 - BAYFRONT EXPRESSWAY, WILLOW ROAD, AND MARSH ROAD ADAPTIVE SIGNAL TIMING PROJECT

TA Role: Funding Agency **Sponsor**: City of Menlo Park



This project will install an adaptive traffic signal system on Willow Road between Middlefield Road and Bayfront Expressway, on Marsh Road between Bay Road and Bayfront Expressway, and on Bayfront Expressway between Marsh Road and University Avenue in the City of Menlo Park to improve traffic flow and reduce traffic congestion during the peak commute periods. The project is in planning phase and the scope of work includes gathering of background data, field review, signal timing analysis, and developing adaptive signal parameters and adaptive signal timing plans.

 Project
 TA Board programmed and allocated \$193,250 for the planning phase in February 2018. The planning phase of this project is completed in December 2018.

 Summary:
 Summary:

Issues:

Schedule:		Original	Baseline	Current Ba	seline (09/18)	Current Forecast		
G	Major Milestones:	Start	Finish	Start	Finish	Start	Finish	
G	Planning	05/01/18	12/31/18	05/01/18	12/31/18	05/01/18	12/31/18	
	Environmental	06/01/18	07/31/18	06/01/18	07/31/18	06/01/18	07/31/18	
	Construction	10/01/18	08/31/18	12/01/18	08/31/19	12/01/18	08/31/19	

Progress This Quarter:

Future This is the final report

(1) Completed project closeout.

None

Activities: This is the final report.

Issues: None

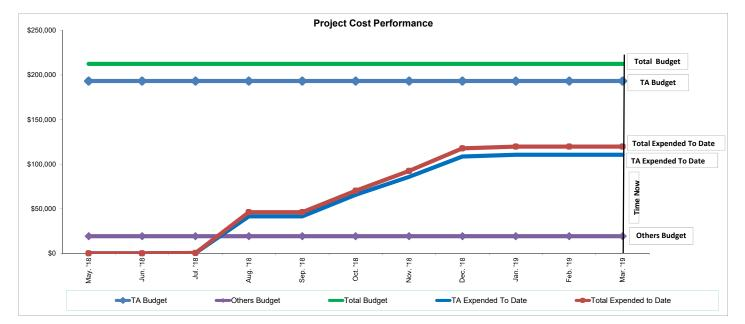
Funding :		Current Contribution	Current % Contribution	Expended	% Expended of EAC	EAC	Estimated % Contribution
G	SMCTA	\$193,250	91%	\$110,432	100%	\$110,432	92%
	Others						
	Federal	\$0	0%	\$0	0%	\$0	0%
	State	\$0	0%	\$0	0%	\$0	0%
	City	\$19,250	9%	\$9,219	100%	\$9,219	8%
	Total	\$212,500	100%	\$119,651	100%	\$119,651	100%

Issues:

The project final accounting is completed. Remaining unused Measure A funds will be returned to TA Highway Program for other projects use.

Budget:						
G	Cost Analysis: Project Level	Current Approved Budget	Expended to Date	Estimate to Complete	Estimate at Completion	Variance at Completion
	ТА	\$193,250	\$110,432	\$0	\$110,432	\$82,818
	Others	\$19,250	\$9,219	\$0	\$9,219	\$10,031
	Total Project	\$212,500	\$119,651	\$0	\$119,651	\$92,849

Note: Budget is for planning phase only. Remaining unused budget will be returned to TA Highway Program.



32

100321 - ROUTE 1/ MANOR DRIVE OVERCROSSING PROJECT

TA Role: Funding Agency

Sponsor: City of Pacifica

Scope: G

This project will widen the Manor Avenue overcrossing structure above Route 1 to accommodate right-turn movement of larger vehicles. The project will install traffic signal systems at the intersections of Manor Avenue and Palmetto Ave, and Manor Avenue and Oceana Boulevard, and provide pedestrian and bicycle facility improvements. In addition, the project will also study an on-ramp for northbound Route 1 at Milagra Drive and Oceana Boulevard, utilizing an existing bus pull-out ramp that is no longer in use.

Project	City of Pacifica issued Notice-to-proceed to design consultant in August 2018. A community meeting was held on November 27, 2018
Status	to introduce the project to residents and businesses. The project is currently in the planning phase. The consultant is working on
Summary:	design development and engineering studies.

Issues:

None

Schedule:	hedule:		Baseline	Current Baseline (09/18)				Current Forecast		
	Major Milestones:	Start	Finish		Start	Finish		Start	Finish	
G	Planning	07/01/18	09/30/19		07/01/18	09/30/19		07/01/18	09/30/19	•

Progress This Quarter:	 (1) Continued to develop geometrics and evaluate design alternatives. (2) Continued to evaluate impacts on right-of-way and bridge assessment. (3) Continued to define and develop Environmental Evaluation and Impact Limits. (4) Continued to research and collect data on utilities and traffic counts. (5) Scheduled the second community meeting. (6) Conducted meeting with Caltrans and City of Pacifica to discuss design alternatives. (7) Developed project Fact Sheet.
Future Activities:	 (1) Continue to develop geometrics and evaluate design alternatives. (2) Continue to develop Environmental Evaluation and Impact Limits. (3) Finalize Purpose and Need statement. (4) Conduct second community meeting scheduled for May 8, 2019. (5) Finalize and submit draft and final reports to Caltrans.

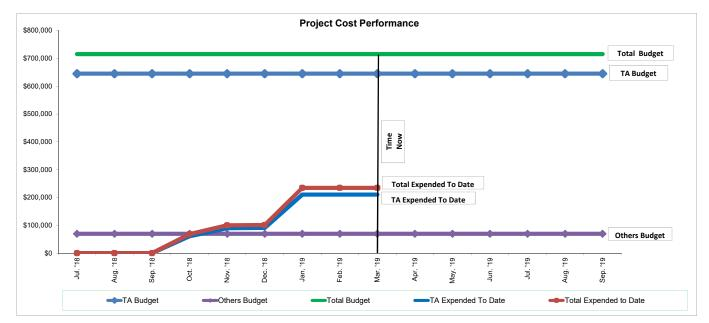
Issues: None

Funding : SMCTA		Current Contribution	Current % Contribution	Expended	% Expended of EAC	E	AC	Estimated % Contribution
	SMCTA	\$645,000	90%	\$210,782	33%	\$64	5,000	90%
	Others							
	Federal	\$0	0%	\$0	0%		\$0	0%
	State	\$0	0%	\$0	0%		\$0	0%
	City	\$70,000	10%	\$23,766	34%	\$7	0,000	10%
	Total	\$715,000	100%	\$234,549	33%	\$71	5,000	100%

Budget:

Cost Analysis: Project Level	Current Approved Budget	Expended to Date	Estimate to Complete	Estimate at Completion	Variance at Completion
ТА	\$645,000	\$210,782	\$434,218	\$645,000	\$0
Others	\$70,000	\$23,766	\$46,234	\$70,000	\$0
Total Project	\$715,000	\$234,549	\$480,451	\$715,000	\$0

Note: Budget is for planning phase only.



Issues: None

100322 - RAILROAD AVENUE EXTENSION PROJECT

TA Role: Funding Agency **Sponsor**: City of South San Francisco

Scope:	Grand Ávenue/Allertor providing connectivity Pacific Railroad (UPRI Avenue extension will ADA compliant curb ra facilities for bicyclists a	n Avenue (East of U.S. 101). between the east and west a R) along the eastern neighbo go under U.S. 101 and be g amps, curb and gutter, paver and pedestrians. The City is	. The proposed Railroad Aven areas of the City of South San orhood will need to be remove grade separated from Airport B ment markings such as crossy also evaluating the need to w	inden Avenue (West of U.S. 101) eastward to ue extension will have three lanes in each di Francisco. An existing railroad spur owned l ed as a result of the project. The proposed Ra coulevard. The Project will include the constru- valks, traffic mitigation measures, and accom- iden the existing Railroad Avenue to accomm ess. Right-of-way acquisitions of adjacent lots	rection by Union ailroad uction of imodate nodate
Project Status Summary:	The City of South San phase.	Francisco issued Notice-to-	proceed to design consultant i	n March 2019. The project is currently in the	planning
Issues:	None				
Schedule:	Major Milestones: Planning	Original BaselineStartFinish11/01/1810/31/19	Start Finish 11/01/18 10/31/19	Current ForecastStartFinish11/01/1810/31/19	
Progress This Quarter:	 (1) Executed Funding / (2) Onboarded consult (3) Began survey and o 	ant.	/ of South San Francisco and	TA.	
Future Activities:	(2) Schedule meeting v(3) Develop geometrics	s and design alternatives.	altrans. nsultant team and City staff.		

Issues: None

Funding :

G

	Current Contributio	Current % Contribution
SMCTA	\$180,00	90%
Others		
Fede	al	\$0 0%
State	\$	50
City	\$20,00	00 10%
Total	\$200,00	00 100%

Expended	% Expended of EAC
\$4,349	2%
\$0	0%
\$0	0%
\$443	2%
\$4,792	2%

EAC	Estimated % Contribution
\$180,000	90%
\$0	0%
\$0	0%
\$20,000	10%
\$200,000	100%

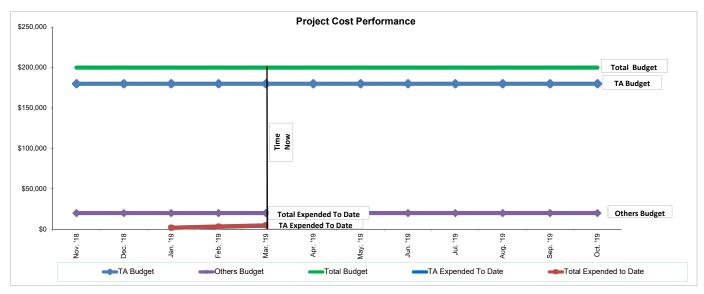
Issues:

None

Budget:

Cost Analysis: Project Level	Current Approved Budget	Expended to Date	Estimate to Complete	Estimate at Completion	Variance at Completion
TA	\$180,000	\$4,349	\$175,651	\$180,000	\$0
Others	\$20,000	\$443	\$19,557	\$20,000	\$0
Total Project	\$200,000	\$4,792	\$195,208	\$200,000	\$0

Note: Budget is for planning phase only.



Issues: None

This page is intentionally left blank.

TA – Caltrain Project

TA - Caltrain Projects: Railroad Grade Separations

00812 - GRADE SEPARATION PROJECT - 25th Avenue (San Mateo)	SMCTA Budget \$74,000,000	Expended \$48,300,000	Remaining \$25,700,000
Scope: This project uses Measure A funds for the environmental/preliminary engineering, final design and right of way phases of work for a two-track elevated grade separation of 25th Avenue San Mateo County. The extension of 28th and 31st Avenues between El Camino Real and Delaware Street and the relocation of the Hillsdale Caltrain Station are also included in the project but are being funded from other sources.			
Phase: Construction. Status: Quarterly report for FY 19 Q3 is pending from Sponsor.			

00813 - GRADE SEPARATION STUDY PROJECT - Broadway (Burlingame)	SMCTA Budget	Expended	Remaining ৫০ সহও ৫10
Scope: The Scope of Work involves preliminary engineering and environmental work needed prior to performing final design and construction of the overall Project. The phase includes advancing the preliminary design to an approximate 35% level and to obtain environmental clearance, which will be sought under both NEPA and CEQA in order to maximize potential for funding subsequent phases of the project.	000-000-		0 0 0 0 0 0 0 0 0 0 0 0 0 0 0 0 0 0 0
Phase: Preliminary Engineering/Environmental (PE/ENV)			
Status: Work continued on preparing studies to obtain a documented categorical exclusion (DCE) for NEPA clearance. The project team was working on 35% design. An amount of \$200,000 was allocated in January 2019 for re-design of an Electrification parallel substation (PS-3), which need to be relocated due to impacts created by the Broadway Grade Separation project.			

_
ດ
2
\sim
ä
Mar
ŝ
~
σ
0
201
0
Jan

TA - Caltrain Projects (Continued):

Railroad Grade Separations			
00814 - GRADE SEPARATION STUDY REPORT – South Linden Avenue/Scott Street	SMCTA Budget	Expended	Remaining
Scone.	\$650,000	\$286,591	\$363,409
The second study by Caltrain in conjunction with the cities of South San Francisco and San Bruno, to explore the feasibility of different alternatives to grade separate South Linden Avenue in South San Francisco and Scott Street in San Bruno from the Caltrain Corridor. This study will include at least one design online that accommodates			
a potential passing track for the Caltrain/High Speed Rail blended system and build upon previously completed studies with current data and revised project alternatives, accounting for current site conditions. It will also evolve a short-rack asternative that necessary score score			
Phase: Planning.			
Status: The City of San Bruno has secured full funding to conduct a traffic study, evaluating the impacts from eliminating the at-grade crossing at Scott Street. Both cities, SSF and San Bruno, have agreed on the scope and fee for the traffic study related to the closure of Scott Street. Caltrain began preparation administratively to execute the extra work.			

	SMCTA Budget	Expended	Remaining
Scope: This is a planning study, led by the City of Menlo Park in close coordination with Caltrain, to explore the feasibility of different alternatives for the grade separation of Ravenswood Avenue from the Caltrain Corridor in Menlo Park. This study will include at least one design option that accommodates a potential passing track for the Caltrain/High Speed Rail blended system and build upon previous studies with the development of a preferred alternative.	\$750,000	\$750,000	0¢
Phase: Planning.			
Status: City staff updated the draft PSR to reflect public comments. The updated draft PSR was presented to City Council on January 15. 2019 and received additional feedback. City staff presented updated project to City Council Rail Subcommittee on January 31, 2019 and received clarification on City Council feedback. The project team updated the PSR to reflect City Councils additional feedback and direction. City Council approved final PSR on March 5, 2019. Alternate C was the preferred alternative, hybrid, partially elevate railroad and partially lower three roadways at Ravenswood, Oak Grove and Glenwood Avenues. Updated the project web page: www.menlopark.org/ravenswood.			

This page is intentionally left blank.

Pedestrian and Bicycle Program Project

San Mateo County Transportation Authority

Sponsor	Project Name	Funded Phase(s)	Project Status	Award Date	Measure A Funds	Measure A Expended	Measure A Remaining
Belmont	Belmont Ped/Bike Improvements Project - Ralston Ave. Corridor	Environmental, final design and construction	Final design was at 100% completion and approved by City Council for advertisement. Caltrans encroachment permit application was resubmitted to address comments and coordination for permitting continued.	Mar 2016	\$882,036	\$88,883	\$793,153
Burlingame	California Drive/Bellevue Avenue Bike-Pedestrian Roundabout	Preliminary design/environmental, final design, right-of-way, construction	Construction was substantially completed and ribbon cutting ceremony was held April 17, 2019.	Apr 2014	\$1,000,000	\$819,488	\$180,512
Daly City	Enhanced Pedestrian and Bicycle Visibility Project	Final design and construction	Punch list items were completed in March 2019. City Council approved Notice of Completion on April 22, 2019.	Mar 2016	\$337,500	\$308,000	\$29,500
Daly City	John Daly Boulevard Streetscape Improvements	Construction	Construction work completed. City staff continued finalizing project costs with contractor. City sent request letter to Transportation Authority (TA) for a time extension to complete scope of work.	Apr 2014	\$1,000,000	\$1,000,000	\$0
Daly City	Mission Street Streetscape Project	Final design and construction	Final design was at 35% completion. City awarded landscape and irrigation design to Gates + Associates of San Ramon.	Mar 2018	\$810,000	\$6,318	\$803,682
Half Moon Bay	Pacific Coast Bikeway Connectivity Project North	Preliminary design/environmental, Project tean final design, right-of-way, construction consultants.	Project team scheduled and conducted interviews with design and environmental consultants.	Mar 2018	\$315,000	\$4,000	\$311,000
Menlo Park	Haven Avenue Streetscape Project	Preliminary design/environmental, final design and construction	Final design was nearing 90% completion. Project team continued to identify funding strategy to address construction shortfall and coordinated improvements with developer.	Apr 2014	\$170,000	\$29,278	\$140,722
Menlo Park	Middle Avenue Pedestrian and Bicycle Crossing	Preliminary engineering/ environmental	City staff revised alternatives and cost estimates. Continued stakeholder and consultant coordination. Project team began preparation for a second outreach Community Meeting.	Mar 2016	\$490,000	\$203,290	\$286,710
Redwood City	Highway 101 Pedestrian and Bicycle Undercrossing	Construction	Project team completed the bidding process and the City awarded the construction project.	Mar 2016	\$500,000	0\$	\$500,000
Redwood City	Hudson Street Bicycle and Pedestrian Improvements	Preliminary engineering, final design and construction	Project completed and closeout process underway.	Jul 2011	\$532,640	\$532,640	0\$
Redwood City	Kennedy Safe Routes to School Project	Construction	Construction commenced.	Mar 2016	\$500,000	0\$	\$500,000
Redwood City	Safe Routes to Schools	Final design and construction	Construction was completed including punch list items.	Apr 2014	\$976,780	\$783,727	\$193,053
San Bruno	El Camino Real/Angus Ave Intersection Improvements	Final design and construction	First amendment to the funding agreement was executed with the TA for a time extension to complete the scope of work. Caltrans encroachment permit was approved. Project team preparing for bid advertisement.	Apr 2014	\$300,000	\$49,004	\$250,996
San Bruno	Transit Corridor Pedestrian Connection Project	Design and construction	City staff was reviewing bids received.	Jul 2011	\$350,000	0\$	\$350,000
San Carlos	Pedestrian Safety Improvement Plan for San Carlos Avenue	Construction	City awarded design and outreach services to GHD. Project team hosted two community open houses, one-on-one site meetings with affected property owners and presented at the March 19, 2019 Transportation and Circulation Commission. GHD incorporated feedback from staff and public outreach to design package.	Mar 2018	\$1,000,000	0\$	\$1,000,000
San Carlos	US 101/Holly Street Pedestrian and Bicycle Overcrossing	Construction	Regional Water Quality Control Board and Caltrans encroachment permits were obtained. Project team was preparing construction bid documents.	Mar-16	\$1,000,000	\$0	\$1,000,000
San Mateo	Hillsdale/101 Bridge Project	Preliminary design/ environmental	Continued project close-out and final invoicing.	Apr 2014	\$875,000	\$853,020	\$21,980

New Measure A Pedestrian and Bicycle Program Project Status Update

Measure A Remaining \$200,000 \$376,304 Measure A Expended \$127,696 \$0 Measure A Funds \$200,000 \$504,000 **Award Date** Mar 2016 Mar 2016 Final design was nearing 100% completion. Completed City of Burlingame encroachment permit process. PG&E new service application was submitted and new electrical service was in process. **Project Status** Final design was nearing 90% completion. Preliminary engineering, environmental, final design and construction Funded Phase(s) Construction

New Measure A Pedestrian and Bicycle Program Project Status Update

	t n	e e	
Project Name	North San Mateo Drive Pedestrian and Bicycle Improvement Project	Sunshine Gardens Safety and Connectivity Improvements Project	
Sponsor	San Mateo	South San Francisco	



San Mateo County Transportation Authority

CAPITAL PROJECTS – Quarterly Progress Report

Definition of Terms

Active Capital Projects - Engineering and Construction Projects currently being executed or funded by SMCTA including the PSR (Project Study Report) phase, the PA/ED (Project Approval and Environmental Document) phase, the PS&E (Plan, Specification and Estimate) phase, the Construction phase, and the Closeout phase.

Current Approved Budget – Originally Board approved budget for the current phase of the project or for the total project + additional budget subsequently approved.

Current Contribution – Funding originally approved by the appropriate governing board for the current phase of the project or for the total project + additional funding subsequently approved.

Estimate at Completion (EAC) – The forecasted cost at completion of the current phase or the forecasted cost at completion of the total project. The estimate at completion cost can be different from the current approved budget. This difference reflects a cost variance at completion (underrun or overrun).

Expended to Date – The cumulative project costs that have been recorded through the current reporting period in the Agency's accounting system + accrual costs of the work performed that have not been recorded in the accounting system; and costs incurred by other agencies as reported.

Issues - Identify major issues and problems (i.e. outside influences, procurement, property acquisitions, etc.) that may impact the project; quantify possible impacts and identify corrective actions.

On-hold Projects – Projects not currently active due to (a) lack of funding, (b) lack of environmental permits, (c) projects funded but yet to be initiated, (d) projects being closed-out, and (e) schedule impacted by other related projects.

Original Contribution – Funding originally approved by the appropriate governing board for the current phase of the project or for the total project.

Variance at Completion – Difference between the Current Approved Budget and the EAC. Positive variance at completion reflects potential project underrun.



San Mateo County Transportation Authority

CAPITAL PROJECTS – Quarterly Progress Report

Abbreviations

- CAP Citizen Advisory Panel
- **CAC** <u>Citizen Advisory Committee</u>
- CEQA California Environmental Quality Act
- EIR/EIS Environmental Impact Report / Environmental Impact Study
- ERM Environmental Resource Management
- EMU Electric Multiple Unit trainset
- MTC Metropolitan Transportation Commission
- **NEPA** <u>National Environmental Policy Act</u>
- PAC Policy Advisory Committee

PA/ED – <u>Project Approval/ Environmental Document</u> – Project documents reflecting approval of environmental impact assessments to the project.

PDT – Policy Development Team / Project Development Team

PS&E – <u>Plan, Specifications and Estimates</u> – Perform Engineering Plans, Specifications, and Estimating tasks from 35% Design to Final Design.

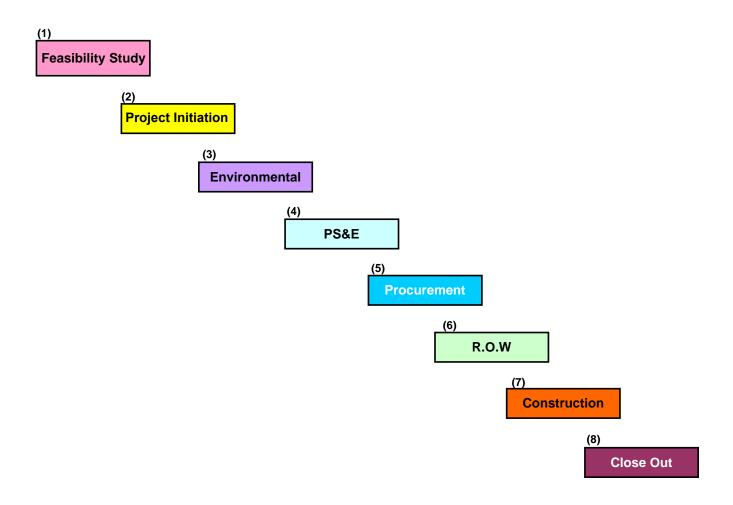
PSR – <u>Project Study Report</u> – A report providing conceptual project information including project scope, environmental assessment, feasibility, scope, costs and schedule.

ROW – <u>Right-of-Way</u> – Land, property, or interest acquired for or devoted to transportation purpose.

RTIP – Regional Transportation Improvement Program

UPRR – Union Pacific Railroad

Project Phases



Note: Phase sequence is as shown; however some phases may overlap.



CAPITAL PROJECTS – Quarterly Progress Report

Performance Status (Traffic Light) Criteria

SECTIONS	On Target (GREEN)	Moderate Risk (YELLOW)	High Risk (RED)
	(a) Scope is consistent with Budget or Funding.	(a) Scope is NOT consistent with Budget or Funding.	(a) Significant scope changes / significant deviations from the original plan.
1. SCOPE	(b) Scope is consistent with other projects.	(b) Scope appears to be in conflict with another project.	
	(c) Scope change has been mitigated.	(c) Scope changes have been proposed.	
2. BUDGET	 (a) Estimate at Completion forecast is within plus /minus 10% of the Current Approved Budget. 	 (a) Estimate at Completion forecast exceeds Current Approved Budget between 10% to 20%. 	(a) Estimate at Completion forecast exceeds Current Approved Budget by more than 20%.
3. SCHEDULE	(a) Project milestones / critical path are within plus/minus four months of the current baseline schedule.	(a) Project milestones / critical path show slippage. Project is more than four to six months behind the current baseline schedule.	(a) Forecast project completion date is later than the current baseline scheduled completion date by more than six months.
	(b) Physical progress during the report period is consistent with incurred expenditures.	(b) No physical progress during the report period, but expenditures have been incurred.	
	(c) Schedule has been defined.	(c) Detailed baseline schedule NOT finalized.	
4. FUNDING	(a) Expenditure is consistent with Available Funding.	 (a) Expenditure reaches 90% of <u>Available Funding</u>, where remaining funding is NOT yet available. 	(a) Expenditure reaches 100% of <u>Available Funding</u> , where remaining funding is NOT yet available.
	(b) All funding has been secured or available for scheduled work.	(b) NOT all funding is secured or available for scheduled work.	(b) No funding is secured or available for scheduled work.